Name:	Date:
-------	-------

Japan, Korea, and Southeast Asia: Test II 110 points

possible

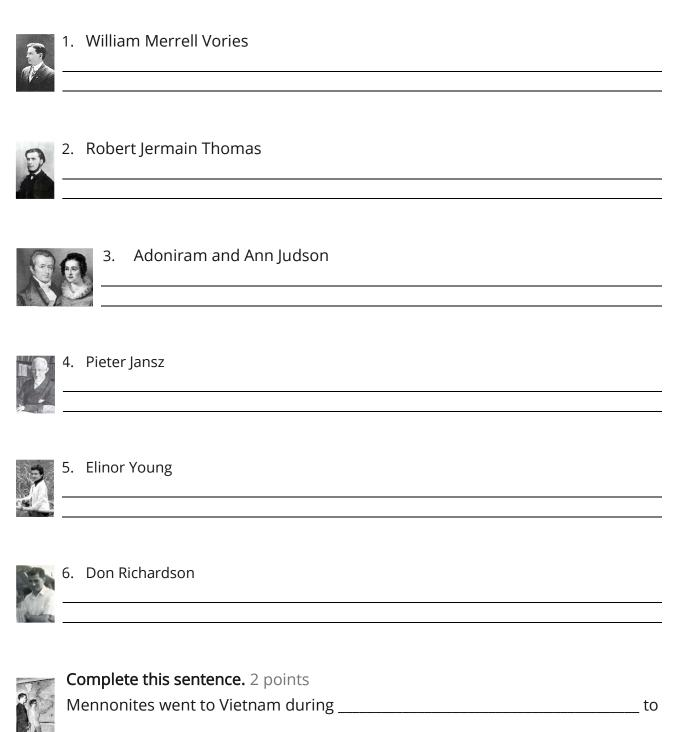
P <mark>art I:</mark> Mat	ch the terms and definitions. 1 point each =	25 points
1	the predominant religion of Southeast Asia	a. archipelago
2	the rim of the Pacific Plate	b. kimchi
3	an ethnic people group in Southeast Asia known for sewing story cloths to record their history	c. Buddhism
4	Japanese warriors	d. region
5	a buffer zone between nations where no fighting is allowed	e. Ring of Fire
6	an alphabet created for the Korean language by King Sejong the Great	f. Siddhartha Gautama
7	the founder of Buddhism	g. hangul
8	pickled cabbage, a traditional Korean food	h. peninsula
9	a part of the earth that has common characteristics	i. hanbok
10	A piece of land almost surrounded by water	j. Hmong
11	pieces of the earth's crust that fit together to cover the earth	k. tectonic plate
12	traditional Korean clothing	l. samurai
13	a product or service that has value and can be traded or sold	m. demilitarized zone
14	the largest religious monument in the world located in Cambodia	n. Angkor Wat
15.	A large group or chain of islands	o. commodity

Part II: Write about it. 38 points

Choose eight countries and write one to two detail-rich sentences that have distinctive information (historical event, person, landmark, or characteristic) about each country. 2 points per country = 16 points

1.	
2.	
3.	
5.	
4.	
5.	
6.	
0.	
7.	
8.	

Write a sentence about the people below. Include where they went and what they did. 2 points per sentence = 14 points



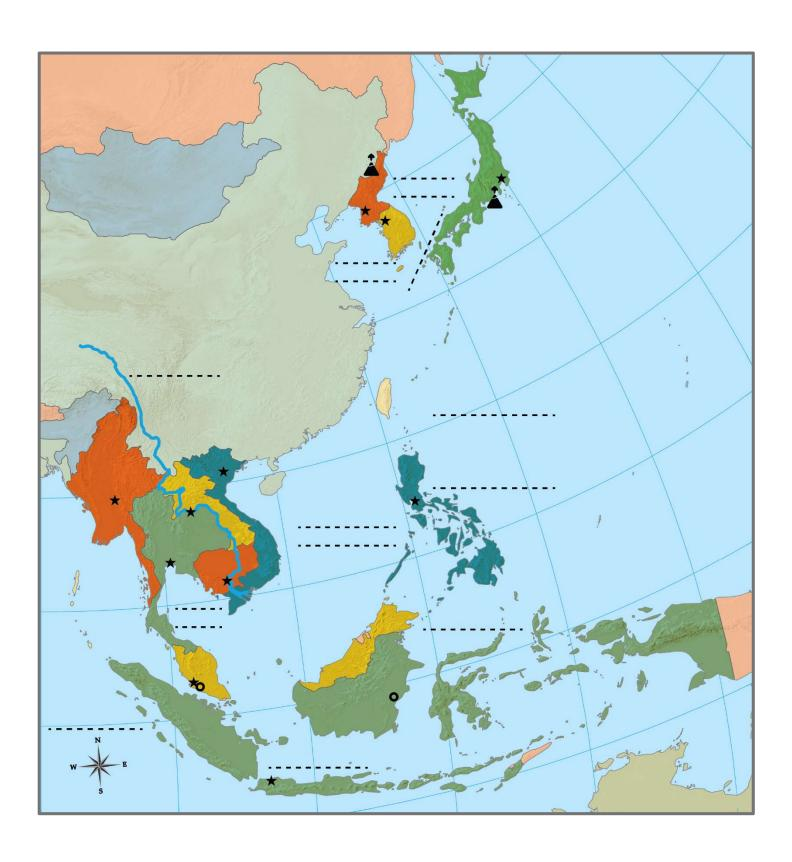
Write three to four sentences about Buddhism in Southeast Asia. Include how it started and what Buddhists believe. 8 points	
	<u> </u>
	<u> </u>
Write three to four sentences about the Spice Trade. Include how and why Southeast Asia was involved. 8 points	

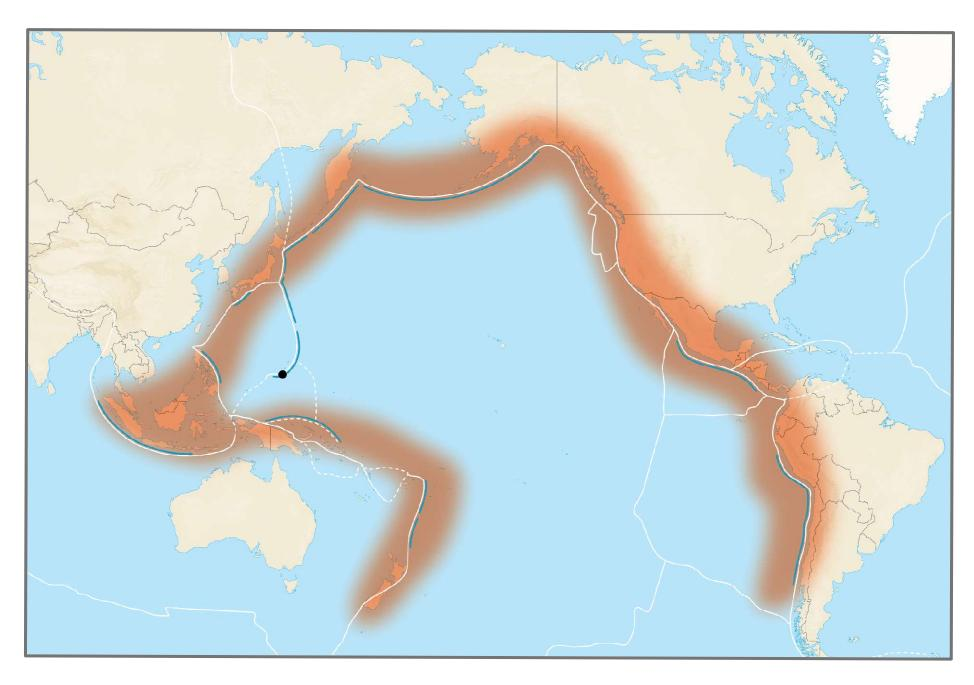
Part II: Geography 47 points

Follow these instructions to complete the poster portion of the test. Put a check mark in the box after completing the item.

Map on Page 7 42 points

	Label each of the eleven countries with capital stars. 1 point each = 11 points			
	Label the capitals of each of the countries. 1 point each = 13 points			
	Label the island-nation in Southeast Asia. 1 point			
	Label thirteen bodies of water. (See the dotted lines on the map.) 1 point each = 13 points			
	Label the highest mountain in Japan and Korea. 1 point each = 2 points			
	Circle the mainland countries of Southeast Asia with a brown colored pencil. 1 point			
	Circle the maritime countries of Southeast Asia with blue colored pencil. 1 point			
	Circle an archipelago with a green colored pencil. 1 point			
	Trace around a peninsula with an orange colored pencil. 1 point			
Map on Page 8 5 points				
	Use a red colored pencil to lightly shade in the area where most of the world's earthquakes and volcanoes take place. 1 point			
	Label the shaded area. 1 point			
	Label the plate that is surrounded by the shaded area. 1 point			
	Complete the fact sentence. 2 points			





_____ of the world's volcanoes and _____ of the world's earthquakes occur in the _____ _____.